
# **Montclair Terrace Sales History**

Address	Date of Purchase	See attached:
15 Montclair Terrace,	6/11/2015	
directly across from tree		"Excerpt from Urban Forestry Council Landmark Tree
25 Montclair Terrace,	1/6/1975	Evaluation Form & Criteria,
directly across from tree		dated 9/30/16", showing the Montclair Redwood tree
33 Montclair Terrace	10/6/2016	in years 1972 – 1983 (approximated by postmark)
40 Montclair	2/19/2014	
44 Montclair	11/2/2012	Note those that have been there the shortest period of
45 Montclair	7/9/1987	time are the amongst the most vocal opponents, several
47 Montclair	3/30/1973	paying over asking price in competition with the tree
50 Montclair	4/18/1995	conspicuously present at the time of purchase.
65 Montclair	8/21/2015	


## Urban Forestry Council Landmark Tree Evaluation Form and Criteria



1972 photo retrieved from SF Library Historic Photo Database on 10/4/16, which possible includes the tree (circled in red). Photo description: View of crooked section of Lombard Street from Telegraph Hill Photo taken: 1972 Feb. 23. Photo ID Number: AAB-4488

Excerpt from Urban Forestry Council Landmark Tree Evaluation Form & Criteria, dated 9/30/16


# Urban Forestry Council Landmark Tree Evaluation Form and Criteria



Historic postcard that includes the tree, circled in red. The postmark notes that this card was mailed in 1976. Retrieved on 10/5/16 from <u>http://picclick.co.uk/Cal-San-Francisco-Lombard-Street-The-Crookedest-Street-182302330339.html</u>

Excerpt from Urban Forestry Council Landmark Tree Evaluation Form & Criteria, dated 9/30/16

## **Urban Forestry Council Landmark Tree Evaluation Form and Criteria**



Historic postcard that includes the tree, circled in red. The postmark notes that this card was mailed in 1983. Retrieved on 10/5/16 from <u>http://picclick.co.uk/California-Lombard-Street-The-Crookedest-Street-San-Francisco-182302330188.html</u>

#### **Additional comments**

Short list of some information and travel articles that include pictures where the tree is visible: <u>https://www.oyster.com/articles/54663-10-outdoor-attractions-you-cant-miss-in-san-francisco/</u>

http://travel-tips.s3-website-eu-west-1.amazonaws.com/holiday-travel-tips-hotel-car-hire-USA-California-San-Francisco-p4.htm

https://www.tripadvisor.com/Attraction\_Review-g60713-d106232-Reviews-Lombard\_Street-San\_Francisco\_California.html

https://en.wikipedia.org/wiki/Russian\_Hill, San\_Francisco#/media/File:Russian\_Hill.jpg

 $\underline{https://authenticwinecountry.wordpress.com/2013/01/02/san-franciscos-lombard-street-the-crookedest-street-in-the-world/}$ 

http://www.onlyinyourstate.com/northern-california/san-francisco/enchanted-san-francisco/

Excerpt from Urban Forestry Council Landmark Tree Evaluation Form & Criteria, dated 9/30/16